
## **Existing Conditions**

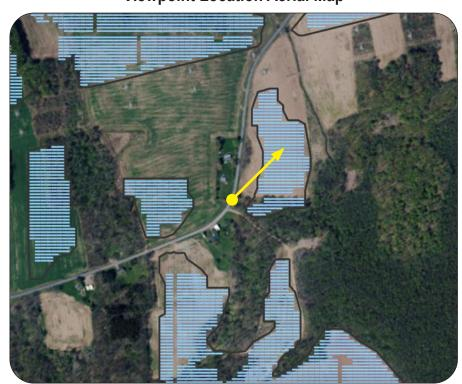




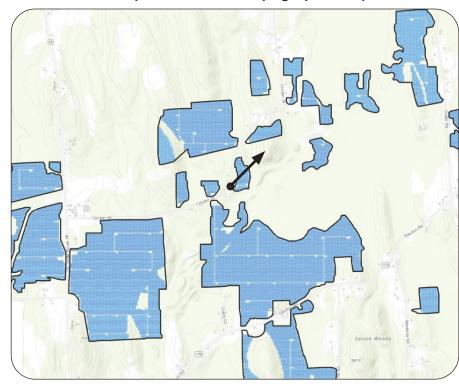


NE

**Viewpoint Location Aerial Map** 



**Viewpoint Location Topographic Map** 





Viewpoint Coordinates	43.14106 -76.62989
Town	Conquest
Viewpoint Elevation (MSL)	465
Distance to Fence Line	200 ft
Direction of View	Northeast
Lens Focal Length	50 mm (Full Frame)
Date/Time of Photograph	11/06/2020, 11:58 AM











VP19 - Cooper ST

Representative Simulation - Proposed Project with Mitigation Five Years: Leaf-On



VP19 - Cooper ST

Representative Simulation - Proposed Project with Mitigation Five Years: Leaf-Off