Existing Conditions





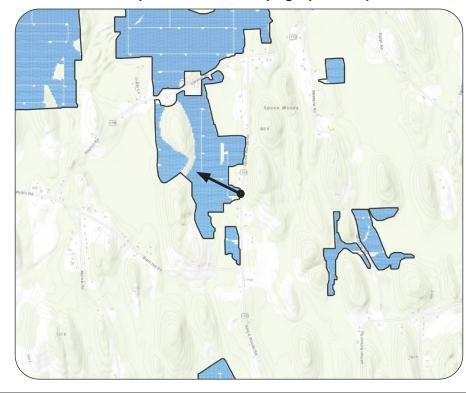


WNW

Viewpoint Location Aerial Map



Viewpoint Location Topographic Map





Viewpoint Coordinates	43.12051 -76.61824
Town	Conquest
Viewpoint Elevation (MSL)	459
Distance to Fence Line	60 ft
Direction of View	West Northwest
Lens Focal Length	50 mm (Full Frame)
Date/Time of Photograph	11/06/2020, 11:11 AM

Visual Simulations of Project Garnet Energy Center Town of Conquest, NY







Existing Conditions

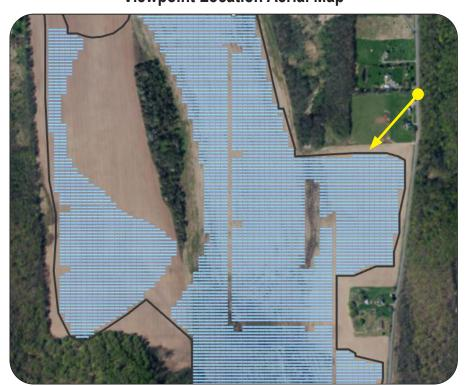




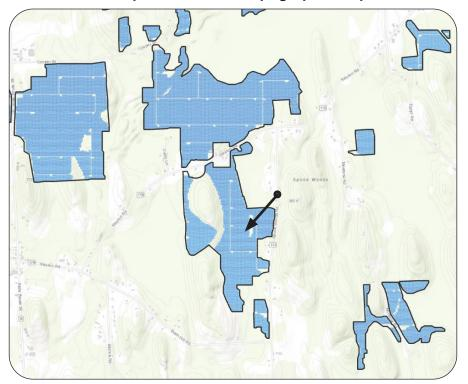


SW

Viewpoint Location Aerial Map



Viewpoint Location Topographic Map





Viewpoint Coordinate	43.12705 -76.61738
Town	Conquest
Viewpoint Elevation (MSL) 488
Distance to Fence Lir	ne 521 ft
Direction of View	Southwest
Lens Focal Length	50 mm (Full Frame)
Date/Time of Photogr	raph 11/06/2020, 11:14 AM









VP13 - Spook Woods RD